GERANIUM LANE (Ord. 15,093-CCS) 6-21-40

.

See Lake Vista Subdivision Docket 1940 Geranium Lane

Contraction of the second s

GERANIUM LANE

CODE 3664

8

GERANIUM STREET

GERMAIN STREET

C.S. 9411 7/3/1894 Changing name of Gaines St. to Germain Street.

GERMAIN STREET

GERVAIS STREET MCS 2947 10/16/64 Dedication from Burke Ave and Curran Blvd. to Benson St.

GERVAIS STREET

CODE 3672

1.1

GIBSON STREET

100 K 10 K 10

- N.C.S. 8264 11/29/1911 From Marigny to Lake changed from Madison St.
 - 7783 C.C.S. 3/1/1924 3/1/1924 Declaring street as never dedicated thru Milne Tract from Edinburg ave. to Monroe Avenue.

GIBSON STREET

GIBSON STREET - #62 - 6/24/54

Authorizing the dedication for street purposes. N. O. R. R. Terminal Board-Grillot Tract - Third Municipal District.

14285 C.C.S. 7/30/1935 Closing of street thru Groves 4-33-40-69 (Sec. 10) in the N.O. Lake Shore Land Co. Tract in the 9th Ward. 3 rd Dist. Gilbert Street 4081 Mcs 5/22/69 Dedication of: From Peltier Drive Extension to St. Maxent St. Extension. Versailles Gardens #4

9114 C.C.S. 6/2/1926 Surveyers - date May 18, 1926 Edgelake Sub-division Hayne Blvd. Berg Ave. Morrison Blvd. and Farrar Ave. GIROD STREET

AN ORDINANCE to authorize the dedication of Girod Street (Code No. 3685),

GIROD STREET

CODE 3685

1

. .

C.C. 395 11/20/1852 Changing of name to Broom St. C.C. 1682 7/6/1854 Formerly Broome. GIROD STREET (NOW N. VILLERE ST.)

C.C. 395 11/20/1852 Changing name to N. Villere St.

GIROND STREET

C.C. 395 11/20/1852 Changing name of street to Howard Street.

GLADIOLUS STREET

<u> HADIOLUS</u> GLADIOLUS Refer to Partic Simile map, E-13- E-17

GLENDOLYN COURT

1/12/ 73

An Ordinance to authorize an Act of Dedication of proposed Glengary Road

AN ORDINANCE to authorize the dedication and acceptance of PROPOSED GLOUSTER ROAD north off Proposed Tilford Road to Lake Forest Boulevard;

GOOD DRIVE (CODE No. 3704)

.

8642 MCS

06/14/82

SEE ORDINANCE

GOLF DRIVE

GOOD DRIVE 945 MCS Feb. 21, 1957

Street Dedication

Merlie Manor Subdivision

GOOD DRIVE

GOODCHILDREN

3983 O.S. 6/9/1858 opening from Poland to Delary

C.C. 395 11/20/1852 Changing name of Good Children to St. Claude Street.

GORDON PLAZA DRIVE 8095 MCS 04/29/81

AN ORDINANCE to authorize the dedications acceptance of a right of way for Gordon Plaza Drive (Code No. 3714), and Vision Drive (Code No. 9254), in Square 5A, and Agriculture Place (Code No.0054) and Marcus Christian Circle(Code No. 1615) in portion of Square 8 of the Gordon Plaza Tract (formerly the Lemie and Levy tract respectively) in the Third Municipal District of the City of New Orleans, State of Louisiana and all as shown in accordance with a Street Dedication Plan prepared by John V. Marshall, C. E., on February 27, 1981.

GORDON ST. (UPTOWN)

N.C.S. 8264 11/29/1911 Changing name to D'Artaguette Street.

C.C.S. 8789 12/5/1925) C.C.S. 9063 5/6/1926) C.C.S. 11143 2/14/1929)

Purchase of property and opening of street

GORDON STREET (DOWNTOWN 9th Ward)

-

GORDON STREET

GOVERNMENT STREET

GOV. NICHOLIS STREET

6136 N.C.S. 10/6/1909 The name of "ospital St. changed to Gov. Nicholls St.

GOV. NICHOLLS STREET

GOVERNOR NICHOLLS M.C.S. 6101 10-11-76

AN ORDINANCE authorizing the sale at public auction of the property known as lots 1, 2 and A of square 18, bounded by Gov. Nicholls street, Chartres street, Barracks street and Decatur street in the second Municipal District, bearing the municipal numbers 523, 525, 527, 529 and 531 Gov. Nicholls street, no longer needed for public purposes.

GRAHAM AVENUE

CODE 3729

-

- ^{- 10}

GRAHAM AVENUE

MCS 3065

4/19/65

Dedication; LaKratt Subd.

GRANADA AVENUE

CODE 3732

1.5

GRANADA DRIVE (Ord. 17504 - CCS) 17-48

An ordinance to authorize the opening and dedication of Granada Drive. That certain streat designated as Granada Drive, consisting of a strip of land 50' wide commencing at a distance of 254' from and north of Mirabeau Ave. See ordinance 17504

GRANADA DRIVE

.

_

CODE 3733



(ORD. 18,144-CCS) 7/20/51 Docket No. 102-50

An ordinance to authorize the dedication & opening of portions of Granada Drive. The said Granada Drive from the intersection of the north property line of Mirabeau Ave. & the west property line of Cartier Ave. thence in a northerly direction and along the west property line of Cartier Ave. a distance of 254' to the point of beginning: (See ord. 18,144)

GRAND AVENUE

CODE 3739

GRAND AVENUE (Ord. No. 15,680 dated 12/1/42)

and the second second

An ordinance to abandon--that portion of-lying between the west side of Third Avenue and Mount Olivet or Fourth Avenue. See Gentilly Park Subdivision.



(Ord. No. 15,680 dated 12/1/42)

.

An ordinance to dedicate the continuation of Grand Avenue. See Ord. No. 15,680 in Gentilly Park Subdivision.

GRAND STREET

CODE 3741

GRAND CANYON COURT 5642 MCS 3/4/75

An Ordinance to authorize the dedication to and acceptance by the City of New Orleans, to the Public use as public streets of certain portions of ground situated in the Fifth Municipal District. City of New Orleans, State of Louisiana, in that Subdivision known as Park Timbers, Section 2. An Ordinance to authorize the dedication to and acceptance by the City of New Orleans, to the public use as public streets of certain portions of ground situated in the Fifth Municipal District, City of New Orleans, State of Louisiana, in that subdivision known as Park Timbers. Section 2. Grand ROUTE DUPAS MCS 3214 12//6/65

Cancellation of common law dedication in Elmwood Sub. according to the Webb survey of 4/7/27

GRAND ROUTE ST. JOHN

1.0

CODE 3744

ŝ,

GRAND ROUTE ST. JOHN

Refer to Public Jerrice may " F-10

5642 MCS

3/4/75

An Ordinance to authorize the dedication to and acceptance by the City of New Orleans, to the public use as public streets of certain portions of ground situated in the Fifth Municipal District, City of New Orleans, State of Louisiana, in that subdivision known as Park Timbers, Section 2. GRANT AVENUE

CODE 3754

GRANT STREET

MCS 1375

5/21/58

Street Dedication

Adjacent to Jefferson Davis School

| GRANT STREET (Portion) | MCS 1335 | 5/1/58 |
|------------------------|------------------|--------|
| Street Dedication | Evangeline Oaks, | Sec. B |

grant street (portion) MCS. 1294 2/26/58

Street Dedication

Donna Villa, Sec. B.

GRANT

MCS. 1270

1/22/58

Amending #625, MCS. St. Ded. Lakeland Acres from SELMA

GRANT STREET 3396 MCS 8/18/66

Dedication from east boundry of Donna Villa Sub. to West boundry of Lakeland AcressmaxWin

in Winston Place Sub.

GRANT STREET

MCS 2014 10/11/60

Street Dedication

Bonita Park 203-58

GRANT STREET Street Dedication

MCS. 1599 3/25/59 Donna Villa Addition

GRANT STREET MCS 1440 7/31/58

Street Dedication Lakeland Acres Addition Subd.

GRANT STREET

CODE 3751

GRANT STREET 1100 MCS 7/11/57

Street Dedication

Dona Villa Subd.

the second second

GRANT STREET 989 MCS 3/21/57

Street dedication (2 portions)

Èvengeline Oaks Subd.

GRANT STREET

MCS 476

ч.,

9/25/55

Dedication fo in Castle Manor Sub.

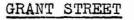
GRANT STREET

C.S. 9411 7/3/1894 Changing name of Genius to Grant Street. N.C.S. 8264 11/29/1915 Changing name to N. Galvez Street. GRANT

MCS. 1206

10/15/57

St. Ded. Lakeland Acres



(Ord. 16,315-CCS) 9-13-45 (Ord. 16,529-CCS) 6-28-46

An ordinance to authorize the opening and dedication of Grant Street. The said Grant St. consists of a strip of ground measuring as follows: Beginning at a point on the east boundary line of the subdivision known as the Blum-Antoine. See ordinance 16,316

See Ordinance 16,529 The prolongation of the south property line of the existing Grant street in the Blum Antoine addition subdivision measuring thence in a wester direction.

GRANT STREET (Ord. 16,539-CCS) 6-28-46

An ordinance to authorize the opening and dedication of Grant St. The said Grant Street consists of a strip of ground measuring as follows Beginning at a point on the east side of Arpent 45 which point is 1250.00 Ft. from the intersection of this Arpent line with the north righ-of-way line of the N.O. Gentilly Highway measuring thence in a northerly direction along this east side of Arpent 45 a distance of 50.00 ft. to a point: thence in a westerly direction beyond Flake Ave. See ordinance 16,539

<u>GRANT STREET</u> (Ord. 16,538-CCS) 6-28-46

An ordinance to authorize the opening and dedication of Grant St. The said Grant St. consists of a strip of ground measuring as follows: ^Beginning at a point on the west side of Arpent line with the north right-of-way line of the N.O. Gentilly Highway measuring thence in a northerly direction along the west side of Arpent 37 a distance of 50.00 ft. to a point. See ordinance 16,538

GRANT STREET

DOCKET #1946

(Ord. 16,836-CCS)

Authorizing the opening and dedication of Grant Street. The said Grant Street consists of a strip of ground measuring as follows: Beginning at a point on the west boundary line of the existing subdivision known as the East View subdivision.

GRANT ST. (ORD. 16,540-CCS) 6-28-46

An ordinance to authorize the opening and dedication of Grant St. The said Grant St. consists of a strip of ground measuring as follows: Beginning at a point on the East side of Arpent 41 which point is 1294.98 Ft. from the intersection of this arpent line with the north right-of-way line of the N. O. Gentilly Highway. See ordinance 16,540)

GRANT STREET (portion) MCS 1557 12/30/58

Street Dedication - Castle Manor Extension Subd

GRANT STREET & (portion of)

MCS. 1636 4/22/59

Street Dedication

Bonita Park Sub., Sec. B

GRANT ST.

MCS. 1123

8/23/57

St. Ded. Castle Manor Addition

GRANVILLE STREAT 3216 MCS 12/16/65 Dedication of in Village de l'Est Section 5 A

GRANVILLE STREET

C.S. 9411 7/3/1894 Changing name of DeArmas St. to Grape St.

11288 C.C.S. 5/24/1929 Purchase of property for the e extension of Grape from upper Bloomingdale to State Street Drive Extension.

11367 C.C.S. Amending #11143 11143 C.C.S. Closing intersection with Joseph St. for opening of new street1

GRAPE STREET

GRAVIER STREET

1001 0.5. 1/28/1845 Resolve to estimate the cost of opening of.

1681 O.S. 3/1/1847 Cleaning and opening to New Canal

8982 C.S. 4/13/1894 Advertise for 5 days for the re-arrangement of from Baronne to Carondelet.

706 C.C. 3/18/1853) 935 C.C. 6/18/1853) Relative to digging ditches.

GRAVIER STREET

GRAVIER STREET CCS 13439 12/2/31

CLOSING FROM FRONT TO DELTA

3555 O.S. 10/19/1857 Intention to open from Poland to Ursuline Convent.

3775 O.S. 3/9/1858 opening from Pologne to the Convent.

5275 O.S. 7/13/1860 Intention to open from upper limits of Ursulines Nuns Property to lower limits of A. Bieband property.

5368 OS 10/18/1860 opening of from upper limits of Ursuline's Nuns to lower line of A. Rieband property.

GREEN STREET or Greene St. (4th & 6th Districts)

3538 A.S. 5/24/1876 From Toledeno to Foucher property changed to S. Liberty St. C.S. 9411 7/3/1894 Changing name of Green St. between Calhoun and Toledano to S. Liberty St.; also changing name of Green St. between Toledano and lower Foucher Line to Howard St. Book of Carrollton 12/26/1860 Naming of Streets. 8432 C.C.S. From Lowerline to the upper Foucher line, Formerly Bore Street.

GREEN STREET

GREENWICH ST. (NOW CAMP STREET)

A.S. 6299 1/21/1880 Changing name of Greenwich St. to Camp Street.

GREENWOOD DRIVE

Greenwood Drive

15,335 C.C.S. 7/1/1941 Change from Greenwood St. from Canal Blvd. to St. Louis St. to Greenwood

Drive.

×

and the second second

Greenwood Street

15,335 C.C.S. 7/1/1941 Change from Greenwood St. from Canal Blvd. to St. Louis St.

to Greenwood Drive.

| | 5.2.252 | a | - | 2 A.2 | | | | | | | |
|----------|---------|---|---|-------|------------|---|------|---------|---------------|---------------|-------|
| ine soon | | | | | | | | n e men | etti soonatuu | | 5 e |
| | | | | | | | 1771 | | | au (65 | 1000 |
| | | | | | 5 anta | | | | | н с. к | 1.110 |
| | | 2 | | | 3.2 | 2 | | | 2 × 2 | | |
| | | | | | | | | | | | |

GREGG DRIVE

Street Dedication

MCS 2174 5/9/61

Carnival Court Sub.

and

Maura Pl. Bonner Drive

GREG DRIVE MCS 2397 3/15/62

Street Dedication- Tropic Gardens Subd.

GREG DRIVE

GREGORY STREET

14285 C.C.S. 7/30/1935 Closing of street thru Groves 3-34-39-70 (Sec. 10) in the N.O. Lake Shore Land Co. Tract in the 9th Ward, 3rd Dist.

Grey Oaks Drive 4031 MCS 2//27/69

Dedication of:

From westerly line of Lake Willow

Drive & East line of Grey Oaks Drive

LaKratt Tract --Section 21 & 22

.

GUADELUPE STREET

14285 C.C.S. 7/30/1935 Closing street thru Groves 31-42-43-66 (Sec. 10) in the N.O. Lake Shore Land Co. Tract in the 9th Ward. 3rd Dist. Guildford Road

5484 MCS 7/29/74

An Ordinance to authorize the dedication and acceptance of GUILDFORD ROAD west off WRIGHT RD

(Ord. 15,093-CCS) 6-21-40

See Lake Vista Subdivision Docket 1940 Gull Street

GULL STREET

GULL STREET

GUS STREET

GUS STREET MCS 2947 10/16/64 Dedication from Hayne Blvd. to Benson St.

GUTMANN STREET

CODE 3806

.

HAGAN STREET (ORD. 8264-CCS) 11/29/11

Section 2. Be it further ordained, etc., That ordinance no. 6737, N.C.S. adopted August 30th 1910 be amended so that in section one, the paragraph"throuh its eintire length." be changed to read "from the Rickerville Line to Carondelet Walk." That the portion of North "agan Ave, from Carondelet Walk to DeSoto St. be known as Hagan St.

HAGAN STREET

8264 NCS 11/29/1911 From Carondelet Walk to DeSoto St. formerly N. Hagan Avenue.

. HAGAN AVENUE (NO)

8264 NC.S. 11/29/1911 - That the portion of N. Hagan Avenue from Carondelet Walk to DeSota St. be known as Hagan St; portion of N. Hagan Ave. from Grand Houte St. John to Florida Ave. be known as Vignaud St. 395 C.C. 11/20/1852 - Changing name from St. John Ave. to N. Hagan Ave. 9908 C.S. 11/2/1894 - City Enginner to prepare plans to widen and open-from Canal to Esplanade Ave. 6737 N.C.S. 8731/1910 - Changing name of its entire length to Jeff. Davis Pkwy. 2339 A.S. 10/1/1873 - North of Canal St. to be called North Hagan Ave.

HAGAN AVENUE (SOUTH)

C.C. 395 11/20/1852 Changing of name from St. John Avenue to S. Hagan Ave.

C.S. 9411 7/3/1894 Changing name of St. John Ave. in 1st, 4th and 6th Districts to S. Hagan Ave.

6737 N.C.S. 8/31/1910 Changing the name of - its ent tire length to Jefferson Davis Parkway

2339 A.S. 10/1/1873 - South of Canal St. to be called South Hangan Ave.

HAGAN AVENUE

HAIK DRIVE (ord.18,592-8/14/53)

ord.that name of that section of street lying bet.Windsor Drive and Mirabeau Ave., presently known as West Windsor Drive be changed to Haik Drive

HAIK DRIVE

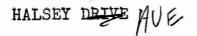
HALSEY AVENUE (Ord. 17,600-CCS) 4-14-49

An ordinance to authorize the opening and dedication of Halsey Ave. The said Halsey avenue consists of a strip of ground commencing at a point where the south property line of Magellan St. intersects the west property line of Halsey Ave. See ordinance 17,600

13,117 M.C.S.

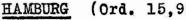
Portion of Dryades Street from Howard Avenue to Philip St. Code 2585

April 20, 1989



. .

CODE 3828



(Ord. 15,994-CCS) 6-18-44

An ordinance to authorize the dedication and opening of certain portions of the above street (See ord. 15,994-CCS)

HAMBURG STREET (MILNE TRACT)

7783 C.C.S. 3/1/1924 Declaring street as never dedicated thru Milne Tract from Edinburg ave. to Monroe Avenue.

HAMBURG STREET

CODE 3835

.

HAMBURG

MCS 1718 7/22/59

Street Dedication Vista Park Addition Subdivision

HAMBURG STREET

DOCKET#1944

(Ord. 15,994-CCS)

Authorizing the dedication and opening of certain portions of Hamburg St. Beginning at a point eighteen feet, no inches and five lines from the Northwest corner of Square 3049 which point is on the West property line of said Square, and measuring thence in a Southwesternly direction a distance of sixty-four ft. ten inches and six lines across Hamburg St. 3326 N.C.S. 11/9/1905 Opening of - From Hickory to Spruce Streets.

HAMILTON STREET

CODE 3841

HAMLIN STREET

CODE 3848

HAMMOND STREET (Ord. 16,315-CCS) 9-13-45 (Or. 16,529-CCS) 6-28-46

An ordinance to authorize the opening and dedication of Hammond street. The said Hammond street consists of a strip of ground measuring as follows: Beginning at a point on the east boundary line of the subdivision known as the Blum-Antoine. See ordinance 16,315 See ordinance 16,529

With the prolongation of the south property line existing Hammond Street.

HAMMOND STREET (Ord. 16,539-CCS) 6-28-46

An ordinance to authorize the opening and dedication of Hammond St. The said Hammond St. is a strip of ground measuring as follows: Beginning at a point on the east dide of Arpent 45 which point is 2550.00 ft. from the intersection of this Arpent line with the north right-of-way of the N.O. Gentilly Highway, measuring thence in a northerly direction along this east side of Arpent 45 a distance of 50.00 ft t a point: thence in a westerly direction beyond Flake Ave. See ordinance 16.539.

HAMMOND STREET (Ord. 16,538-CCS) 6-28-46

An ordinance to authorize the opening and dedication of Hammond St. The said Hammond St. consists of a strip of ground measuring as follows: Beginning at a point on the west side of Arpent 37 and 2659.34 ft. north of the intersection of this Arpent line with the north right-of-way line of the New Orleans Gentilly Highway measuring thence in a northerly direction along the west side of Arpent 37 a distance of 50.00 ft. to a point: See ordinance 16,538

HAMMOND STREET

DOCKET#1946

(Ord. 16,836-CCS)

Authorizing the opening and dedication of Hammond St. The said Hammond St. consists of a strip of ground measuring as follows: Beginning at a point on the west boundary line of the existing subdivision known as the East View Subdivision. HAMMOND STREET

MCS. 1599 3/25/59

Street D3edication

Donna Villa Addition

HAMMOND STREET 7517 MCS 03/03/80

AN ORDINANCE to authorize the dedication and acceptance of portions of HAMMOND STREET HAMMOND STREET 10588 MCS 06/27/85

AN ORDINANCE authorizing the Notarial Act of Exchange, Revocation of Dedication of August Court, the dedication and acceptance of new sections of HAMMOND STREET (Code No.3853)

HAMMOND STREET

•

CODE 3853

•

HAMMOND STREET MCS 2891 7/6/64

Dedication from West property line **fm** of Lurline St. to the East line of Rosalia Drive

1 2 2

2 4 M 1075 3 M

HAMMCND STREET MCS 1557 12/30/58

Street Dedication- Castle Manor Extension Subd.

HAMMOND STREET * MCS 1440 7/31/58

Street Dedication - Lakeland Acres Addition Subd.

HAMMOND STREET (portion) MDS 1335 5/1/58 Street Dedication Evangeline Oaks, Sec. B

HAMMOND STREET

MCS. 1294

2/26/58

Street Dedication

Donna Villa, Sec. B

HAMMOND STREET 1270 MCS 1/9/58

Amending #625 MCS so as to change the name of Brookwood St. to Hammond St. HAMMOND

MCS. 1206

10/15/57

St. Ded. Lakeland Acres

HAMMOND ST.

MCS.1123

8/23/57

St. Ded. Castle Manor Addition

HAMMOND STREET (portion) 1100 MCS 7/11/57

Street Dedication Dona Villa Subd.

HAMMOND STREET 989 MCS 3/21/57

Street Dedication Evengeline Oaks Subd.

HAMMOND STREET MCS 476 9/25/55

Dedication of in Castle Manor Sub.

HAMMOND ST. (ORD.16,540-CCS) 6-28-46

An ordinance to authorize the opening and dedication of Nammond St. The said Hammond St. consists of a strip of ground measuring as follows: Beginning at a point on the east side of Arpent 41 which point is 2594.98 Ft. from the intersection of this Arpent line with the north right-of-wat line of the N.O. Gentilly Highway. See ordinance 16,5400* Book of Carrollton 7/19/1854 12/26/1860 Naming of Streets.

C.S. 9411 7/3/1894 Changing name of Washington St. to Hampson St.

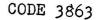
HAMPSON STREET

CODE 3861

HAMPSHIRE PLACE (PRIVATE STREET)

In La kratt Tract on Base Maps 34 & 35

HAMPSHIRE PLACE (PRIVATE)



HANCOCK ST.

(Algiers)

9411 C.S. 7/3/1894 - Changing name of street to Hermosa St.



15997 C.S. 3/8/1900 - Changed name of st. to ST. MAURICE AVE.

HANEY DRIVE MCS 2707 10/17/63

Dedication and acceptance in Dorsett Park Syb. Curran Road & Unity Drive HANEY DRIVE

. .

May 6, 1965 3083 MCS

a one-foot strip of ground to be annexed to and made

part of Haney Drive (Was changed from Dorsett Drive)

HANEY DRIVE CODE 3865

Ľ.

1

202 2020

HANOVER ROAD

4710 MCS

10/21/71

A certain portion of ground north of Proposed Plainfield Drive, to Flossmoor Drive in the LaKratt Tract

Repealed by M.C. 5. 4725 11/19/71 SEE: M.C. 5. 4726 11/19/71

HANSBOROUGH AVE. (Villa Sites)

14285 C.C.S. 7/30/1935 - Changing name of Judy St. to Hansborough Ave.

HANSBROUGH AVENUE

PROPOSED HARBOR CIRCLE 4895 MCS 7/7/72

An Ordinance to authorize the dedication & Acceptance of PROPOSED HARBOR CIRCLE - a loop street west off Townsend PLACE in Section 13 of tje La Kratt Tract (former New Orleans Lakeshore Land Co.Subdivision) in the Third Municipal District of the city of New Orleans

HARCOURT DRIVE (ORD. 17,008-CCS) 9-26-47

An ordinance to authorize the opening and dedication of Harcourt Drive. The said Harcourt Drive consists of a strip of ground beginning 1680 Ft. from the intersection of Mirabeau and Paris Ave. See ordinance 17,008) AN ORDINANCE to authorize the dedication and acceptance of Harbourview Drive

HARCOURT DR.

s š

Refer to Rublic Service Drops. D- 11

HARCOURT DRIVE

HARDING PLACE (Algiers) 8412 C.C.S. 4/29/1925 - Harding Place, from Hermosa St. to Bodenger Blvd., shall hereafter be known as Majestic Place.

CODE 3883

HARDING DRIVE

HARMONY ST.

14961 C.C.S. 10/11/1939 - An. ord. accepting five parcels of land from the Housing Authority of N.O. and naming and dedicating same as St. Extensions needed for public use. Also, the procedure has voided certain St. areas-one of them being Harmony St., which voiding has been permitted by the City of N.O. in order to facilitate the development of this public housing project

HARMONY STREET

HARNEY STREET

_

HARNEY ST.

8412 **C.C.S.** 4/29/1925 - Eighth St. from Pontchartrain Blvd. to N.O. Public Highway shall hereafter be known as Harney St.

HARNEY STREET 1420 MCS 7/10/58

Harney Street between the Jefferson-Orleans Parish Line and the West Property Line of Pontchartrain Blvd. shall hereafter be known as West Harney Street.

HARNEY, WEST STREET 1420 MCS 7/10/58

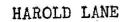
Harney Streets between the Jefferson-Orleans, & Parish line and the West Property line of & Pontchartrain Blvd shall be called W. Harney



MCS 3065

4/19/65

Dedication; LaKratt Subd.



_



CHANGED TO DUCHESS XX STREET

HARRIS AVENUE

HARRIS

Refer to Pintric Service may D-15

HARRISON

MCS 1794 7/22/59 5thmp

Street renaming

to Jennifer

HARRISON DRIVE

HARRISON AVENUE

CODE 3914

. .

HARRISON AVENUE MCS 3030

3/5/65

CHANGED FROM PELOPIDAS STREET FROM BAYOU ST. JOHN TO PARIS AVENUE

P-Co-8-D gurassine interes it vegas

HARRISON AVE

HARRISON AVE, WEST MCS 2072 12/1/60

Changed formerly 24 th Street.

HARRISON, WEST AVENUE

HARRISON COURT

HARRISON COURT

Refer & Cublic service : mp. D-8

Harrow Road

5484 MCS

7/29/74

An Ordinance to authorize the dedication and acceptance of HARROW ROAD, south off GUILDFORD ROAD

HART/ST. ANDREW PLAYGROUND

MCS 2013 10/11/60

Naming of Playground

to Ernest B. Norman

HASTING PLACE

7742 C.C.S. 2/19/1924 - From Felicity St. to St. Mary St. - now - Formerly Magazine Place.

. ...

HASTINGS PLACE

HATHAWAY PLACE

.

HAUCK STREET

HAUCK DRIVE MCS. 1223

St. Ded. Merlie Manor, Sec. B.

Hauck Drive Code #3942

11366 MCS CAL #13474

8 - 21 - 86

An ordinance to authorize dedcation and acceptance

| • • • • • • • • • • • • • • • • | | 1-11-14-14-1-14-14-14-14-14-14-14-14-14- | | ······································ | |
|---|-----------------------------------|--|-------------------------------|--|-----------------------|
| | o human anns a na chlann a' n | antisti ti ti mangatiri ka | | | |
| | | եշ կառում է ստեղել՝ թվակարին ան | an the state of the state | | |
| | | 11 X X X X X X X X X X X X X X X X X X | | | |
| | | | | | |
| 197 - 2 1990 (162 1 1990 - 27 - | | | e na a suite saara kaana | ta a si't sea. Gail airean su | · • · · • • • • • • • |
| | | | | | |

HAWK STREET (Ord. 15,093-CCS) 6-21-40 See Lake Vista Subdivision Docket 1940 Hawk Street.

Constant much the same or said white has a start of

HAVANA PLACE

CODE 3952

.

HAVANA STREET

15,028 C.C.S. 3/12/1940 Declaring never to have been dedicated HAVANA STREET from Edinburgh Street to the rear line of the lands of Gentilly.

in the first state where the state of the st

HAVANA ST.

1153 C.C. 7/29/1853 - opening of From ??? 2629 C.C.S. 7/27/1915 - Closing of - within the radius of Mexico on one side and Brutus on the other side & St. Anthony Ave. & Paris Ave. 2827 A.S. 11/4/1874 - Ordinance providing for Havana St. to be opened through certain lots in Suburb Gurno.

HAVANA STREET

CODE 3949

•

5186 MCS

7/17/73

AN ORDINANCE to authorize the dedication and acceptance of HAVANA PLACE EXT.

HAWK STREET

HAWTHORNE STREET

HAWTHORNE PLACE

7742 C.C.S. 2/19/1924 - From Clematis Ave. to Primrose Walk changed to Acacia.

8412 U.C.S. 4/29/1925 - Hawthorn St. from Louisa to Piety St. shall hereafter be known as Acacia

....

HAY PLACE

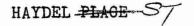


e . (ORD. 9067, 12156)

Refer to Public Survice My, B-8

HAYDEL STREET (Ord. No. 18,015) CCS 2/2/51

From the intersection of the south property line of Selma Street with the east property line of Ray Avenue; thence, in an easterly direction and along the south property line of Selma Street a distance of 110': thence, continuing in the same direction and along the south property line of Selma Street projecting a distance of 90' to the point of beginning: thence, to the left at an angle of ninety degrees and in a northerly direction a distance of



HAYDEL HEIGHTS PLACE

CODE 3990

.

HAYNE BOULEVARD 7491 MCS 02/11/80

AN ORDINANCE to close a portion of HAYNE BOULEVARD from France Road to Jourdan Road, all in the Third Municipal District, and to provide otherwise with respect thereto.

HAYNE BLVD.

HAYNE BLVD. (fromm Press to Columbia) MCS1799 11/30/59

Street Renaming

Portion of Hayne from Press to Columbia redesignated Campus Blvd.

HAYNE BLVD.

MCS. 1601 3/25/59

Property Exchange & Street Dedication

Voiding portion of Existing Hayne Accepting portions of Hayne Blvd.

Pontchartrain Park Sub. Sec. 3-C

HAYNE BLVD. MCS 1459 7/31/58

Street Dedication- Section 3B Pontchartrain Park Subd.

HAYNE BLVD. MCS 1458 7/31/58

Street Closing - Pontchartrain Park Subd.

HAYNES BOULEVARD

(Ord. No. 15,482 CCS) 12/23/41

An ordinanace amending Ordinance No. 15,455 CCS being an ordinance authorizing the Mayor to purchase from the owners thereof for the City of N. O. certain property situated in the Third District of this City for the purpose of widening Haynes Blve. at the intersection of Downman Road. See Ord. No. 15,482 CCS. HAYNE BLUD. (Ord. 15,399-CCS) 9-5-41

An ordinance a ccepting the dedication of $\not\in \not= \not\neq \not\neq \not\neq \not\neq \not\neq \not\neq \not\neq \not\neq \not\neq \not=$ certain streets in that section bounded by Hayne Blvd. See ordinance 15,399

Heather Court 5968 MCS 4/30/76

An Ordinance to authorize the dedication and acceptance of proposed Heather Court, being a culde-sac street between Dartmoor Drive and Burke or Burk Road, all within the limits of the proposed subdivision in the third district known as Gabriel' Court Subdivision all as delineated on a plan of Street Dedication by Curry Dixon & Sons, Inc., dated February 24, 1976.

HEATON STREET

HEATON-

(ORD. 14944)

Repu to Public Service may F-7

HEATON ST.

14944 C.C.S. 9/12/1939 - An. ord. providing for the sale of property being a portion of meaton st. and being no longer required for public use.

12/26/1860 & Book of Carrollton 7-19-1854 Name of Streets

HEDWIDGE LANE

-

HEDWIGE LANE (Ord. 15,315-CCS) 4-10-41

An ordinance for providing for the dedication of the aforesaid property received by the City to be a new street through the said Maryland Con Court, to be known as Hedwige Lane. See ordinance 15,315

HEDWIGE LANE

15,372 C.C.S. August 5, 1941 Dedication of new street through Maryland Court to be known as HEDWIGE LANE. 15.326 C.C.S. June 24, 1941 HEDWIGE LANE dedicated to become part of a public street between Maryland Court and Bellaire Drive. 15,315 C.C.S. June 10, 1941 Providing for exchange of property in Maryland Court Subaivision & Third District for portion of (Over)

HELENA STREET

HELENA ST.

3714 C.C.S. 8/29/1916 - Closed of Helena St. from St. Patrick property Line to Iberville St/

PROPOSED HEMPSTEAD ROAD

5177 MCS

6/8/73

AN ORDINANCE to authorize the dedication and acceptance of PROPOSED HEMPSTEAD ROAD (east portion) west off Bundy Road to Proposed Edenboro Road; and Proposed Hempstead Road (west portion) west off Proposed Edenboro Road to Proposed Glouster Road; Hempstead Road M.C.S. 6068 9-2-76 AN ORDINANCE authorize the dedication and acceptance of the proposed widening of hempstead Road (west portion) from Edenboro Road to Glouster Rd. in Wimbledon Subdivision section 23, Lot 5B, of the LaKratt Tract.

HENDEE AVENUE MCS 2673 7/18/63

Street Voiding:

Within the area of the Wm. J. Fischer Homes Project LA 1-16.

HENDEE AVENUE (Ord. 17,811-005) 4/28/50

An ordinance to authorize an Act of Dedication of Hendee Ave. from Bringier St. to Wall Blvd. Beginning at the southeast corner of the intersection of Whitney Ave. and Bringier St. run thence in an easterly direction along the southern line of Bringier St. a distance of 530' to the point of beginning; thence at an angle to the right of 90' and in a southerly direction a distance of 1150' to Wall Blvd. See ordinance 17.811.

The U S Government 15.643-CCS 9-25-42 will not close portions of fiendee Street and Opelousas Ave described in above Ord. to public use as long as private owners hold and own the West Bunk abutting property along Hendee St or the South abutting property along Opelousas Ave.

HENDEE STREET

HENDEE STREET

HENDERSON STREET

15

MCS 1794



.

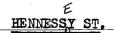
Street Renaming to Nathaniel



HENLEY STREET

HENLEY STREET 3306 MCS 4/4/66 Dedication in Section 12 of La Kratt Tract

.



(North)

9411 C.S. 7/3/1894 - Changing name of Napoleon St. between Canal St. and City Park Ave. to

N. Hennessy St.



9411 c.S. 7/3/1894 - Changing name of Napoleon St. between canal and Julia Sts. to S. Hennessy st

HENDERSON STREET

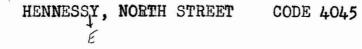
HENDERSON

Refer to Public Service Service J-11

5 × × × ×

HENNESSY, SOUTH STREET CODE 4047

1.1



HENRY CLAY AVENUE

10,243 C.S. 1/29/1875 - between St. Charles Ave. and Victor St. be reduced in width to 30' from curb to curb and sidewalks be increased in width.

14,072 C.S. 3/10/1898 - Changing the name of Henry Clay Ave. from the Lake side of St. Charles Ave. to Palmer Ave.

HENRY CLAY AVENUE

HENRY ST.

9411 C.S. 7/3/1894 - Changing name of street between Peters Ave. and roucher tract to Willow St.

7742 C.C.S. 2/19/1924 - Changing name to Castiglione between Gentilly Ave. and Jefferson Davis St.

.

HERALD STREET (Ord. 17,894-CCS) 8/11/50

An ordinance to authorize the opening and dedication of Herald St. The said Herald St. according to the said survey by Adloe Orr, Jr and Associates, Consulting Engineers, dated March 15, 1950 a copy whereof is annexed here to and made part hereof, consists of two strips of ground, as follows: Se ordinance 17,894

HERALD STREET

CODE 4061

. . . .

HERALD STREET

MCS. 1587 2/18/59

Street Dedication

Huntlee Village, Sec. D.



100

395 C.C. 11/20/1852 - Changing name to S. Rampart St.

HERITAGE DRIVE

4396 MCS

11. IQ

10/9/70

Dedication of HERITAGE DRIVE in the Community Unit Plan of La Kratt Tract from Avalon Way to Forest Glen Road

HERMES, EAST STREET

HERMES, SOUTH STREET

CODE 4072

0.00

HERMOSA ST.

(Algiers)

9411 C.S. 7/3/1894 - Changing name of Hancock St. to Hermosa St.
14745 C.C.S. 7/1/1938 - An ord. providing for the purchase of a certain tract of land 50' wide connecting Bodenger Blvd. with Hermosa St. for the purpose of being dedicated as a public street or thoroughfare.

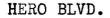


(Ord. No. 16,367 C.C.S. 12/17/45)

ورا مساحد و و مر برو ما و

An ordinance to close - having a width at right angles of 7' and a length along old Square 245 of 153'; as shown by the area designated as No. 10 on plan B-5/1-1146-A.

HERMOSA STREET



HERO BLVD. 3214 MCS 12/16/65

Cancellation of commo n law Dedication in

Elmwood Bub.

Webb. 4/23/2/ Hardie 1/9/21-

HERO BLVD. MCS 2673 7/18/63

Street Voiding:

Within the area of the Wm. J. Fischer Homes Project LA 1-16. HERO BLVD.

2724 C.C.S. 9/8/1915 - Acceptance of an act of dedication of land for highway to be known as Hero Blvd. HERO STREET

1702 MCS

7/27/59

Closing of From Victory Drive to Eldon Street

HERO BOULEVARD - Ord. 18,713 CCS - 3/25/54

An ordinance to accept as dedicated a portion of Hero Boulevard, in the OAKDALE SUBDIVISION, located in the Fifth Mun.District of the City of N.O., said portion being delineated on a plan by F. B. Grevemberg, C.E., dated Dec. 15, 1930.

HERON STREET

HERON STREET (Ord. 15,093-CCS) 6-21-40

See Lake Vista Subdivision Docket 1940 Heron Street

AND A DESCRIPTION OF THE OWNER OF THE OWNER.

AN ORDINANCE to authorize the dedication and acceptance of a parcel of ground measuring 50 feet in width by 192 feet in length for the extension of HERSCHEL STREET (Code No. 4095) between Lot 5A and Lot 5B of Arpent 5 in the Fifth Municipal District of the City of New Orleans.

was not a second of a

HERSCHEL STREET 8351 MCS 10/27/81

AN ORDINANCE to authorize an Act of Dedication of HERSCHEL STREET (Code 4095).

An Ordinance to amend Section 3 of Ordinance 5054 M.C.S. entitled "An Ordinance" authorizing the exchange and transfer of portions of HERSCHEL STREET Fifth municipal district no longer needed for public use Also see 5386 MCS for info. 5054 MCS

1/3/73

AN ORDINANCE authorizing the exchange and transfer of that portion of ground running from the east side of HORACE st. to the west side of FLANDERS St.

NERSCHEL STREET

. . .

HERSCHEL

St. Dedication

MCS. 1546 12/23/58

Plantation Estates Sub.

HERSCHEL

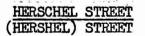
MCS. 1521 11/12/58

Street Dedi;cation

Hyman Blace Sub.

HERSHEL STREET - Ord. #18,661 - 12/18/53_____

An ordinance to dedicate Hershel from Kabel Drive to the dividing line between Lots Nos. 20 and 21 in Oak Ridge Park Subdivision.



(ORD. 18,315-CCS) MAY 2, 1952

An ordinance to authorize the dedication of Herschel (Hershel) Street from Kabel Drive in an easterly direction for a distance of 140.0'.

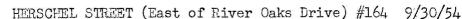
OAK RIDGE PARK

HERSCHEL STREET (Ord. 17,600-CCS) 4-14-49

An ordinance to authorize the opening and dedication of Herschelf St. The said H erschell St. consists of a strip of ground commencing at a point where the north property line of Herschell St. intersects the west property line of the Behrman Heights Subdivision. See ordinance 17,600

HERSCHELE STREET (Ord. 17,894-CCS) 8/11/50

An ordinance to authorize the opening and dedication of Herscheld Street The said Herschel Street, according to the said survey by Adloe Orr. Jr., and Associates, Consulting Engineers dated March 15, 1950 a copy whereof is annexed hereto and made part hereof. consists of two strips of ground as follows: The first strip of ground commences at a point marked M. on the easterly line of Huntlee Drive, as hereinabove described.



An ordinance to authorize the dedication and acceptance of, River Oaks Subdivision.

HERSCHEL STREET (West of River Oaks Drive) #164 9/30/54

An ordinance to authorize the dedication and acceptance of, River Oaks Subdivision.


HESSER STTEET

CODE 4103

.

HEVIA ST.

395 C.C. 11/29/1852 - Changing name of street to LAFAYETTE ST.



HEWES STREET

.



5/7/1936

14387 C.C.S. Widening of Pontchartrain Blvd and exchanging certain portions of street property belonging to city of N.O. and no longer required for public use.

HIAWATHA STREET

HIAWATHA STREET MCS 2077 11/25/60

Street Closing:

Bounded by Liberty Terrace Subd., Sq. 5B, Velie St. and Sq. 4B, Third Dist., no longer needed for public purposes. HIAIWATHA

St. 100 & Rubble Service hop E-13

NIBERNIA AVENUE

HIBERNIA AVENUE MCS 2361 1/4/62

An ordinance providing that Hibernia Ave., extending from the East side of Bayou St. John to Press Dr. shall be known as Robert E. Lee. Bivd.

HIBERNIA AVENUE (portions of) Widening MCS 2187 5/9/61

Street Dedication Pontchartrain Park, Sec. 4

and portions of Providence Pl. Campus Blvd. Vienaa Ct. Madrid St.

HIBERNIA AVENUE (Ord. 16,486-CCS) 5-3-46

An ordinance authorizing and directing the closing of all public streets, portions of avenues and parks in the property of Pontchartrain Realty Company, Inc. in the Third District of this city, in the place known as Mirabeau Gardens in Sections "F" and "G" bounded by Hibernia Ave. See ordinance 16,486.

HIBERNIA AVENUE

15.028 C.C.S. 3/12/1940 HIBERNIA AVENUE from Paris Avenue to St. Anthony Avenue no longer needed for public use and exchanged for portion of ground needed for street purposes. 15.028 C.C.S. 3/12/1940 Providing for the re-opening or opening of HIBERNIA AVENUE. also the dedication.

HIBERNIA AVENUE (Formerly Edinburgh Ave)

15,028 C.C.S. 3/12/1940 Dedication of Edinburgh Ave (now HIBERNIA AVENUE) from Paris Avenue to London Avenue Canal. 15,028 C.C.S. 3/12/1940 Naming of HIBERNIA AVENUE from Paris Avenue to St. Anthony Avenue.

HIBERNIA AVE.

7742 C.C.S 2/19/1924 - From Spanish Fort to Hayne Blvd. changed from Edinburgh;
14940 C.C.S. An. ord. accepting from the Pontchartrain Realty Co. the dedication of certain streets, avenues, drives, parks, bounded by Hibernia Ave. Paris Ave. Gentilly Ave., Mirabeau Ave. to St. Anthony Ave.

9652 C.C.S. 3/22/1929 - Accepting in exchange from
Victor & Prevost Inc. certain newstreets.
nibernia Ave. from middle line of St. Anthony
Ave to the line of Elysian Fie ds Ave. projected.

HICKERSON DRIVE

MCS. 1294 2/26/58

Street Dedication

Donna Villa, Sec. B.

HICKERSON DRIVE

CODE 4140

.

HICKMAN STREET

HICKMAN AVENUE CCS 18138 6/29/51

Changed from Franklin Ave. from Hanyes Blvd to Morrison Road.



9411 C.S. 7/3/1894 - Changing name of Seventh and Sauve Sts. to mickory St.

| 12 12 | | | | | | 28 | (1.0) | | | | | | | |
|-------|-------|------|-----------|---------|-----------|---------|----------|-------|---------|---|--------------------|------------|----------|---|
| | | ** | Sala | | | | <u>.</u> | | | | n w _{att} | r 1.15 | | |
| | | | 2.00 2 | | | | | | | | | | •••• | |
| | | | 57 K | 14 × 1 | 77 AV | 5 Y - X | | 145 X | | | 1.01 | | | · |
| | 2 m 1 | 6.00 | | e ner a | | | 5 5.55 | - | ar 18 a | | • | | | a |
| | | × | | - | | | | | - | - | 5 x - 3 x | | | - |

and the second sec

HICKORY STREET

HIDALGO

7742 C.C.S 2/19/1924 - Almonaster from Canal Blvd. to Orleans St. changed to Hidalgo

A set of the set of th

and the second of the second o

HILDAGO STREET

Paderas Canal right-of-way, known as Paderas Canal, Benefit St. extension and Higgins Blvd. extending eastward from Almonaster Ave. extension to Alvar St. shall hereafter be known as Higgins Blvd.

HIGGINS BLVD.

HIGGINS (portionsof) MCS 1939 6/28/60

Street Dedication

Farnsworth-Gentilly Ind. Dist

Dk. 79-60

HIGH COURT

HIGHCOURT

Refer to Tullie service more H-8

HIGHLAND

7/19/1854 - Book of Carrollton 12/26/1860 Naming of streets.

and a second contract of the second contract

مارد هريد هيورد منتية المنا بالا د

a contraction of a second s

10

and the second second

HIGHLAND AVENUE

HIGH SCHOOL PURPOSES

5871 N.C.S. 6/1/1909 - Buying the following sqs. for the purpose of New High Schools, Sqs. bounded by: Carrollton Ave. Tulane Ave. Solomon & Uolla Sts. - Napoleon Ave, Jena, Prytania, & Pitt Sts .- Esplanade Ave, Rocheblave, Barracks, & Dorgenois Sts. 7039 N.C.S. 2/8/1911 - Purchase property for the enlargement of site for school in the square bounded by Napoleon Ave, St. Chas. Ave., Jena & Pitt Sts.

HILLARY

7/19/1854 - Book of Carrollton, Name of Sts. 12/26/1860

. سور دی د د د د

a a mana mina ana

.

HILLARY STREET

CODE 4176

•

HILWOOD STREET

HISTORY or HISTOIRE ST.

63 C.C. 6/1/1852 - Opening of From ??? 395 C.C. 11/20/1852 - Changing name of street to Kerlerec st.

k s s s s s s

HODGE

7742 U.C.S. 2/19/1924 -Juncture with S. Galvez to State S. Drive to be known as S. Galvez.

· · · · ·

HOFFMAN ST. (Or. Gen'L Pershing)

```
7742 C.C.S - Changing name to General Pershing
     between Lower Bloomingdale Line and Gen.
   Pershing St.
8789 C.C.S. - Closing of - from Bloomingdale line
     to Joseph St.
9063 U.C.S. - Closing of intersection with Joseph
 St.
11143 C.C.S. - Closing. - from Octavia to Joseph
11367 C.C.S. - Amending $11143 C.C.S.
```

HOLIDAY DRIVE 1086 MCS 6/27/57

Street Dedication Holiday Park Subd.

(Repealing # 858 MCS)



.

MCS 4592

.

7/6/71

SEE: GENERAL DEGAULLE DRIVE

HOLLIDAY DRIVE

.

Holiday Drive/Behrman Place Connection MCS 1410 7/9/58

Street Dedication Elmwood Bub.

Portions of Holiday Drive/Behrman Place Connection Parcels 24, 25, 27, 28

HOLIDAY HEIGHTS SUBDIVISION MCS1919 5/31/60 Street Dedication (Repealing #1911 MCS) Sub. Dk. 191-56

HOLIDAY PARK SUBDIVISION MCS. 1560 12/23/58

Dedication and Exchange of Streets

Portion of Wall Blvd. Fiesta Drive Mac Arthur Blvd. portion of crosswalk

HOLIDAY PLACE

CODE 4191

•

•

HOLIDAY PLACE

Street Dedication

MCS 1911 5/3/60

Holiday Heights Sub.

HOLIDAY STREET CODE 4192

HOLLYGROVE STREET

HOLLY GROVE

2968 N.C.S. 3/28/1905 - Opening from Birch to Green St. 3326 N.C.S. 11/9/1905 - Opening of-from Green to Spruce St.

HOLLYHOCK LANE (Ord. 15,093-CCS) 6-21-40

See Lake Vista Subdivision Docket 1940 Hollyhock Lane

The second se

15-827- ecs

HOLY CROSS TRACT

15,827-CCS 8-17-43 Strip or portion of ground on the eastern side of the Holy Cross Tract as required by the dedicator herein commencing at the point of junction of the eastern property line of Holy Cross Tract (which is also the present west property line of Reynes Street and the southern property line of Florida Ave.

HOMEDALE AVENUE

HOMEDALE PARK ANNEX (Sub-division)

12656 C.C.S. Exchange of property for opening of Vicksburg St. from Weiblen Place to Greenwood. 13026 C.C.S. Dedicating part of property in nomedale Park Annex as Vicksburg St.

the second of th

.

HOMER STREET

HOMER ST.

1

den goo

1696 1696 C.C.S. 8/5/1914 - Close between Atlantic and and verret Ave.

n , p m

۰.

(Ord. 17,766-CCS) 3/3/50

An ordinace to authorize the acceptance and dedication of Homer St. The said Homer St. 1st Portion: A portion commencing 1568 feet, 10 inches and 7 lines as measured along the Todd-Johnson and Southlawn Subdivision- Leonard Property line . See ordinance 17,766

HOMER STREET

HOME ST.

(3rd. Dis't. Citrus)

9411 C.S. 7/3/1894 - Changing name of Pope St.

a anno a an an ballar

to Home St.

an i n' an is is sama

HONDURAS ST.

14285 C.C.S. 7/30/1935 - Closing street thru Groves 2-3-34-35-39-70 (Sec. 10) in the N. O. Lake Shore Co. Trast in the 9th. Ward, 3rd. Dict.

.

and the second second

HONEY BROOK

14285 C.C.S. 7/30/1935 - Closing street thru Goves 2-35-38-91 (Bec. 10) in the NO. O. Lake Shore Land co. trant in the 9th. ward, 3rd. dist.

ر ب في بست ،

....

HONEYSUCKLE LANE 9447 MCS 12/12/83

AN ORDINANCE authorizing the dedication and acceptance of HONEYSUCKLE LANE.

HOPE STREET

CODE 4221

Refers to Pullie Service mys F-11

• .

HOPKINS TRACT

14912 C.S.S. 6/15/1939 - An. ord. authorizing the purchase of certain portions of lot No. 1 of the mopkins plantation on the northern and eastern side of Gentilly Gardens Sub.



7742 C.C.S. 2/19/1924 - From juncture with S. Tonti st. to lower line of Morlas tract changed to S. Tonti St.

contract of the state of the second states and the states of the second states and the states of the second states

· · · ·

HORACE STREET 5524 MCS 9/23/74

An Ordinance changing the name of "HORACE STREET" in the Fifth Municipal District to "Cypress Acres Drive" FROM WALL BLVD. to General De Gaulle Drive. HORACE STREET

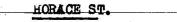
5054 MCS

1/3/73

HORACE STREET

CODE 4226

HORACE (aboy) Refer to Public Service my. K-14



(Algiers) Page 8

8264 N.C.S. 11/29/1911 - Changing name from Orleans St.

م سور مر مر ۲۰۰۶ م م سور مر ۲۰۰۰ م سور مر ۲۰۰۰ میں میں میں میں م سور مر ۲۰۰۰ م

a rarra a si ri na ar go an o or na

HORIZON COURT 10094 MCS 10/10/84

AN ORDINANCE to authorize the dedication and acceptance of porion of HORIZON COURT (Code No. 4224) AN ORDINANCE to authorize the dedication and acceptance of portions of HORIZON DRIVE (Code M No. 4225) 9822 MCS

05/09/84

AN ORDINANCE to authorize the dedication and acceptance of portions of Horizon Drive, etc

11/05/82

AN ORDINANCE to authorize the dedication and acceptance of HORIZON DRIVE (Code No. 4225) HORN ST.

(lake Shore)

14613 C.C.S. 8/25/1937 - Closing of street thru Grove 72 (Sec. 10)

14285 C.C.S. 7/30/1935 - Closing street thru Grove 36 (Sec. 10) in the N.O. Lke Shore Land Co. tract in the 9th. ward, 3rd. Dist.

.

. . . .

HORNUFF STREET

CODE 7228

HORNUFF STREET

HOSPITAL STREET

7/3/1894 9411 C.S. 7/51/1894 Extending Hospital St. from Rampart St. to Lake; also changing name of Bayou Road from N. Rampart St. to N. Claiborne to be known as Hospital St. 6136 N.C.S. 10/6/1909 The name of Hospital St. changed to Gov. Nicholls St. 4911 C.C.S. 2/26/1918 Closing of Hospital St. from Belleview subdivision line to Taylor Avenue

HOUSE NUMBERING

7909 C.S. 8/4/1893 Regulating the numbering of Houses in the City of N.O. 8706 C.S. 2/9/1894 Amending Section #14 Ordinance 7909 C.S. 8/4/1893 12/4/1912 Amending Ordinance 7909 C.S. 11 C.C.S. . . . 8/4/1893 6115 N.C.S. 10/6/1909 Designate House numbers and building permits. 3110 N.C.S. 6/1/1905 House numbering on State St. in rear of St. Charles.

HOWARD AVENUE

8264 N.C.S. 11/29/1911 That the street running along the upper or southwest side of the N.C. Navigation Canal from Rampart to Carrollton Ave. shall be known as HOWARD AVENUE.

2446 C.S. 9/3/1887 From the levee to Camp St. Formerly Delord St. and from Camp St. to the new Basin Formerly Triton Walk St.

-

HOWARD AVENUE 10,099 MCS 10/10/84

SEE ORDINANCE

| | | - | 10 MM (15 | 1. (21) (1) | 5 M-420 | | | |
|--------|------|---|-----------|---------------------|---------|---|---|------|
| s | | | | | | · | | |
| (** 1) | | | ~ ~ | | | | · · · · · · · · · · · · · · · · · · · | |

The second s

× .

7742 C.C.S. 2/19/1924 From Canal to Richmond Place now LaSalle St.

C.C. 395 Changing of name from Girond and Cedar to Howard St.

7645 C.S. 6/1/1893 That the alignment of Howard St. from First to Toledano Streets be made to conform to the plan etc.) C.S. 9411 7/3/1894 Changing name of Green St. between Toledano and lower Foucher line to Howard St. (OVER)

HOWARD AVENUE

CODE 4231

HOWARD STREET (NOW PERRIER ST.)

6299 A.S. 1/21/1880 Changing name of Howard St. to _____ Perrier St.

HOWARD PLACE

7742 C.C.S. 2/19/1924 From First Street to Philip ______ St. now Nyanza Place.

and a second a second and a second a se

HUDSON STREET

(ALGIERS)

8412 C.C.S. 4/29/1925 Fourth Ave., from Fifth St. to J.J. Manson Line shall hereafter be known as Hudson Street.

an an an and a second a second and a second a s

a a na ana ana

HUDSON PLACE

CODE 4241

HUDSON PLACE MCS 2620 5/2/63

Street Dedication - Aurora Gardens Extension # 3 Subd.

HUDSON PLACE

MCS. 1700 7/22/59

Street Dedication

Aurora Gardens Ext. #1

HUDSON STREET 3214 MCS 12/16/65

Dedication East of Indiana Street to the West Property line of J. J. Manson in Elmwood Sub.

Cancellation of dedication according to the Webb Survey of 4/7/27

HUDSON STREET

CODE 4238

HUMANITY STREET

9683 C.C.S. 3/29 1927 Accept dedication of.



8582 MCS

04/28/82

SEE ORDINANCE FOR DETAILS OF SALE:

-

HUMANITY STREET 8670 MCS

SEE ORDINANCE

07/06/82

HUMANITY STREET

CODE 4249

HUMANITY STREET - MCS #64, 6/24/54

An ordinance revoking the dedication of all that portion measuring 49.02' in width from the West side of Alvar Street to the line of the Loumet Subdivision.

HUMBOLT AVENUE IN VILLA SITES

14,285 C.C.S. 7/30/1935 To be renamed Burke Ave.

анын ал ал

а а а **с**

a a ^a aga a sa ditas a m

HUNTER STREET

-

CODE 4255

.

HUNTERS STREET

C.S. 9411 7/3/1994 Changing name of street to Eads Street.

Huntington Park Drive 3886 MCS 8/1/68 Dedication of: From Morrison Rd. to Crowder Road.

Huntington Park Drive 4073 MCS 5/15/69

Remaning -to be named Benson Court

HUNTLEE DRIVE (Ord. 18,457-CCS) 7-22-49

An ordinance to authorize the opening and dedication of Huntlee Drive. See ordinance 18,457

HUNTLEE DRIVE

DOCKET # 1949

(Ord. 17,728 - CCS)

.

16-4

Authorizing the opening and dedication of from Anson St. to Gen. Meyer Ave.

HUNTLEE DRIVE (Ord. 17,894-CCS) 8/11/50

An ordinance to authorize the opening and dedication of Huntlee Drive. The said Huntlee D Drive according to a survey by Adloe Orr. Jr.. and Associates. Consulting Engineers. dated March 15, 1950, a copy whereof is annexed hereto and made part hereof, consists of a strip of ground, commencing at a point marked B, which point B lies at a distance of 108.67 Ft. in an easterly direction, along the southerly property line of Anson St. See ordinance 17.894.

HUNTLEE DRIVE MCS. 1587 2/18/59

Street Dedication Huntlee Village, Sec. D

HUNTLEE DRIVE

CODE 4262

.

HUNTLEE VILLAGE, SECTION D MCS1909 5/17/60

Street Dedication

Amending and correcting Ord. 1587 MCS HUNTLEE VILLAGE, SECTION D

MCS. 1587 2/18/59

Street Dedication Huntlee Drive

Dover Street Dover Street Neil Avenue Ken Court Berkley Drive Lang Street Herald Street Three Crosswalks Also dedicating Square 24 as park area

HURON BOULEVARD

(Now Devine Ave., Edgelake Lands, Villa Sites)

All Numbers --- Tract 17

HURON STREET

(VILLA SITES)

14,285 C.C.S. 7/30/1935 Street to be renamed Devine Avenue

, which is a set of the set of the

HURST STREET

7742 C.C.S. 2/19/1924 From Audubon Park to Lowerline Street changed from Irma Street. From Lowerline to Leake Avenue changed from Mississippi Street.

and the provide in the set of the set

8412 C.C.S. 4/29/1925 Freret Place, from Joseph St. to Octavia Street shall hereafter be known as Hurst St.